

EXISTING TEMPORARY **FUTURE STAGE 30A** RETARDING BASIN/ SUPERLOT FUTURE STAGE 31A (INDICATIVE ONLY) (INDICATIVE ONLY) 750 IC 750 IC

FOR CONTINUATION SEE BELOW LEFT



NOTES:

- These plans are preliminary only and have not been approved by Council. They are subject to change without notice and have been provided as a guide only. This plan must be read in conjunction with the Plan of Subdivision. If any discrepancies are identified between the two plans, the Plan of Subdivision takes precedence. Proposed services and connection points shown are reliminary only and subject to authority advice and approval. Vehicle crossing locations shown are subject to Council
- approval
 Existing surface levels refer to the existing surface surveyed by Beveridge Williams & Co
 Ply Ltd in August 2021.
 Finished surface levels shown are preliminary only and may be subject to change during
 desion and/or construction.
- design and/or construction.

 The depth of fill can be determined by calculating the depth between the existing and
- Fill depths do not take into account any removal of topsoil, grubbing, or excavation associated with the construction of any temporary or permanent infrastructure with

- subdivision
 The plan shows the indicative extent of fill greater than 200mm in depth. These extents may be subject to change during design and/or construction. Fill less than 200mm in depth is not shown on this plan.
 The fill depth shown on this plan. The fill depth shown on this plan is for fill placed during construction of the subdivision whilst the site is under the control of Beverdge Williams & Co Pty Ltd. Beverdge Williams & Co Pty Ltd. Beverdge Williams & Co Pty Ltd. Beverdge Williams & Co for yt Ltd has no wither knowledge or records of any other filling works throughout this subdivision, including prior to the survey being undertaken, or after the combellion of construction. completion of construction.

 Beveridge Williams & Co Pty Ltd will not be liable for any loss or damages incurred or suffered by any party due to the use of the plan or relying on the information contained
- within the plan
- within the plan. Fill volumes and depths are calculated between the design surface and existing surface, except in areas where standing water was present in the August 2021 survey. In areas where standing water was present in 2021, existing surface levels are shown to an additional survey completed during construction. Areas of standing water will be dewatered, desludged and filled under level 1 supervision. In areas where standing water has been dewatered, desludged, and filled under level 1 supervision the approximate fill depths have been outlined in the above table.

SERVICE OFFSET TABLE

Approved Reg. No.

20.08.2024

FUTURE INS31 (INDICATIVE ONLY)

BALLARTO ROAD

	Gas		ND - Water		Water		Electricity		Telecommunication		Sewer	
Location	Side	Offset (m)	Side	Offset (m)	Side	Offset (m)	Side	Offset (m)	Side	Offset (m)	Side	Offset (m)
BANKSIA WAY	N	2.10	N	2.50	N	2.95	S	2.60	S	1.90	N/S	1.30
GREVILLEA GROVE	Е	2.10	E	2.50	Е	2.95	W	2.60	W	1.90	W/E	1.30/1.00
KHAKI DRIVE	S	2.10	S	2.50	S	2.95	N	2.60	N	1.90	S	1.00
TIMBERWOLF DRIVE	E	2.10	Е	2.50	Е	2.95	W	2.60	W	1.90	Е	1.00

NOTE: STREET TREES ARE TO BE PLANTED IN THE CENTRE OF ALL NATURE STRIPS

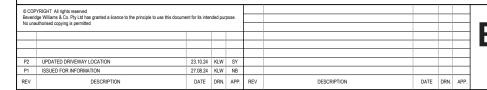


WARNING BEWARE OF UNDERGROUND SERVICES

ne locations of underground services are approximate only an their exact position should be proven on site. No guarantee is given that all existing services are shown. cate all underground services before commencement of work

DIAL 1100 BEFORE YOU DIG

PRELIMINARY PRINT NOT FOR CONSTRUCTION











Development & Infrastructure Consultants ph: 03 9524 8888 www.beveridgewilli


Project Details	RIVERFIELD SQUARE STAGE 31 CITY OF CASEY
Drawing	MARKETING PLAN

(SHEET 1 OF 2)


Sheet 01 of 02 1:500 @ A1

Ŋ

2101578 31 M01 P2




DIGITAL RENDER - LOCATION 1
INTERSECTION OF KHAKI STREET & TIMBERWOLF DRIVE LOOKING NORTH WEST



DIGITAL RENDER - LOCATION 2
INTERSECTION OF BANKSIA WAY & TIMBERWOLF DRIVE LOOKING NORTH EAST



DIGITAL RENDER - LOCATION 3 INTERSECTION OF BANKSIA WAY & GREVILLEA GROVE LOOKING NORTH WEST



DIGITAL RENDER - LOCATION 4
GREVILLEA GROVE LOOKING SOUTH

PRELIMINARY PRINT NOT FOR CONSTRUCTION

© COPYRIGHT All rights reserved										Г
	Beveridge Williams & Co. Pty Ltd has granted a licence to the principle to use this document for its intended purpose.									
No unauthorised copying is permitted										11
										1
] !
										1
P2	UPDATED DRIVEWAY LOCATION	23.10.24	KLW	SY						1
P1	ISSUED FOR INFORMATION	27.08.24	KLW	NB						1
REV	DESCRIPTION	DATE	DRN.	APP.	REV	DESCRIPTION	DATE	DRN.	APP.	

BROWN COMMUNITIES



M WAN 0.08.2024	/ //	
M WAN	L L Be	everidge Willi
N.BALL		J
0.08.2024		
N.BALL	Develonment	& Infrastructure Cons
E0008351	•	a iliilasti actare cons
0.08.2024	1 Glenferrie Road	ph: 03 9524 8888
PS1000	Malvern VIC 3144	www.beveridgewillia

Williams	Project Details	RIV ST/ CIT
e Consultants	Drawing Title	MA

	RIVERFIELD SQUARE STAGE 31	Sheet	02 of	02		
	CITY OF CASEY	Scale				
	CITT OF CASET	NOT TO	SCALE	= I		
ng M	ARKETING PLAN	110110	00,12	-		
	(SHEET 2 OF 2)	Project Ref	Stage No	Drawing No	Rev	
(SHEET 2 OF 2)	(SHEET 2 OF 2)	2101578	31	M02	P2	
			• .			