






DIGITAL RENDER - LOCATION 1
ERNSTBROOK DRIVE LOOKING WEST



DIGITAL RENDER - LOCATION 2
INTERSECTION OF CADET WAY AND CORNSILK DRIVE LOOKING NORTH WEST



DIGITAL RENDER - LOCATION 3 ERNSTBROOK DRIVE LOOKING SOUTH WEST



DIGITAL RENDER - LOCATION 4
CADET WAY LOOKING NORTH WEST

PRELIMINARY PRINT NOT FOR CONSTRUCTION

© COPYRIGHT All rights reserved Beveridge Willams & Co. Pty Ltd has granted a licence to the principle to use this document for its intended purpose. No unauthorised copying is permitted									
P4	LIMIT OF WORKS, CADET WAY SERVICE OFFSET	03.05.24	NB	NB					
P3	UPDATED RETAINING WALL LEGEND	04.03.24	NB	NB	P8	LIMIT OF WORKS, LOT 2925 LEVELS AND 2924 CROSSOVER	07.08.24	AP	NB
P2	EXISTING DAM ADDED	15.12.23	AP	NB	P7	UPDATED NOTES	10.07.24	NB	NB
P1	RETAINING WALL UPDATES	20.11.23	AP	SY	P6	FILL LEVELS TABLE ADDED	25.06.24	NB	NB
P0	ISSUED FOR INFORMATION	20.10.23	BL	SY	P5	STAGE BOUNDARY, ES LEVELS	07.06.24	NB	NB
REV	DESCRIPTION	DATE	DRN.	APP.	REV	DESCRIPTION	DATE	DRN.	APP.

BROWNCOMMUNITIES



Designed Date	B.LEONG 20.10.2023						
Drawn	B.LEONG	L Be	veridge Williams				
Checked	S.YOUNG		•				
Date	20.10.2023						
Approved	S.YOUNG	Development &	Infrastructure Consultants				
Reg. No.	PE0005609	Developmento	ient a innastractare consultants				
Date	20.10.2023	1 Glenferrie Road	ph: 03 9524 8888				
PS Number	PS921377P	Malvern VIC 3144	www.beveridgewilliams.com.au				

roject etails	RIVERFIELD SQUARE STAGE 29 CITY OF CASEY	Scale
rawing	MARKETING PLAN (SHEET 2 OF 2)	Proje